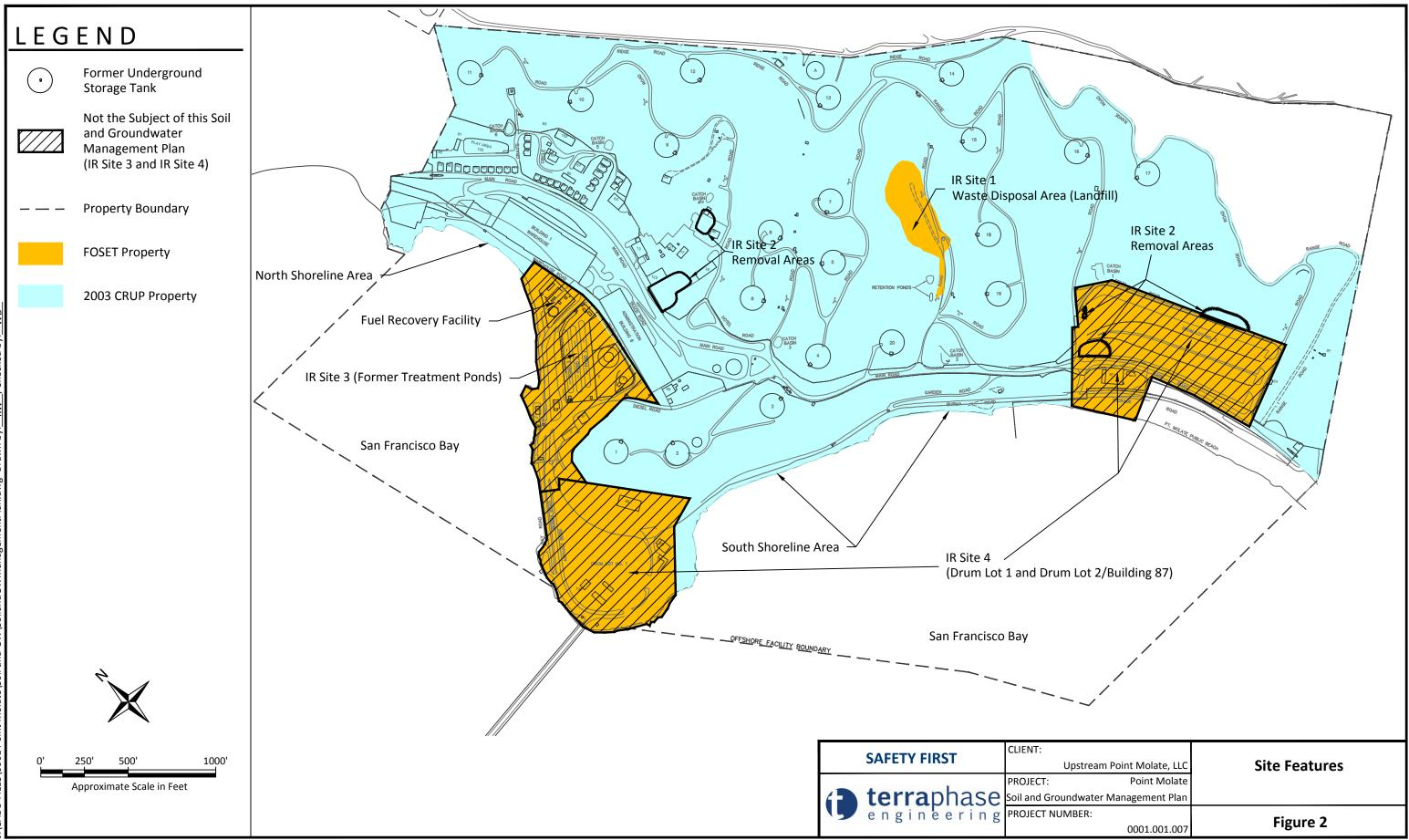
ATTACHMENT B

TERRAPHASE ENGINEERING NFD SITE PLAN





ATTACHMENT C EDR REPORTS



San Francisco Bay Trail At Point Molate Point Molate Richmond, CA 94801

Inquiry Number: 4512485.4 January 13, 2016

# EDR Historical Topo Map Report with QuadMatch™



6 Armstrong Road, 4th floor Shelton, CT 06484 Toll Free: 800.352.0050 www.edrnet.com

# EDR Historical Topo Map Report

### Site Name:

Site Name:	Client Name:
San Francisco Bay Trail At Poi	Nichols Consulting Eng.,
Point Molate	8795 Folsom Boulevard
Richmond, CA 94801	Sacramento, CA 95826
EDR Inquiry # 4512485.4	Contact: Brett Bardsley



EDR Topographic Map Library has been searched by EDR and maps covering the target property location as provided by Nichols Consulting Eng., Chtd. were identified for the years listed below. EDR's Historical Topo Map Report is designed to assist professionals in evaluating potential liability on a target property resulting from past activities. EDRs Historical Topo Map Report includes a search of a collection of public and private color historical topographic maps, dating back to the late 1800s.

Eng.,Chtd.

Search Results:		Coordinates:	
Site Name: Address: City,State,Zip: P.O.# Project: Maps Provided	San Francisco Bay Trail At Poir Point Molate Richmond, CA 94801 567.04.55 EBRPD SF Bay Trail at Pt Mola	Latitude: Longitude: UTM Zone: UTM X Meters: UTM Y Meters: Elevation:	37.9473 37° 56' 50" North -122.4211 -122° 25' 16" West Zone 10 North 550862.44 4200125.88 22.00' above sea level
2012 1996 1995 1980 1973 1959 1948 1947	1915 1899 1895		

#### **Disclaimer - Copyright and Trademark Notice**

This Report contains certain information obtained from a variety of public and other sources reasonably available to Environmental Data Resources, Inc. It cannot be concluded from this Report that coverage information for the target and surrounding properties does not exist from other sources. NO WARRANTY EXPRESSED OR IMPLIED, IS MADE WHATSOEVER IN CONNECTION WITH THIS REPORT. ENVIRONMENTAL DATA RESOURCES, INC. SPECIFICALLY DISCLAIMS THE MAKING OF ANY SUCH WARRANTIES, INCLUDING WITHOUT LIMITATION, MERCHANTABILITY OR FITNESS FOR A PARTICULAR USE OR PURPOSE. ALL RISK IS ASSUMED BY THE USER. IN NO EVENT SHALL ENVIRONMENTAL DATA RESOURCES, INC. BE LIABLE TO ANYONE, WHETHER ARISING OUT OF ERRORS OR OMISSIONS, NEGLIGENCE, ACCIDENT OR ANY OTHER CAUSE, FOR ANY LOSS OF DAMAGE, INCLUDING, WITHOUT LIMITATION, SPECIAL, INCIDENTAL, CONSEQUENTIAL, OR EXEMPLARY DAMAGES. ANY LIABILITY ON THE PART OF ENVIRONMENTAL DATA RESOURCES, INC. IS STRICTLY LIMITED TO A REFUND OF THE AMOUNT PAID FOR THIS REPORT. Purchaser accepts this Report "AS IS". Any analyses, estimates, ratings, environmental risk levels or risk codes provided in this Report are provided for illustrative purposes only, and are not intended to provide, nor should they be interpreted as providing any facts regarding, or prediction or forecast of, any environmental risk for any property. Only a Phase I Environmental Site Assessment performed by an environmental professional can provide information regarding the environmental risk for any property. Additionally, the information provided in this Report is not to be construed as legal advice.

Copyright 2016 by Environmental Data Resources, Inc. All rights reserved. Reproduction in any media or format, in whole or in part, of any report or map of Environmental Data Resources, Inc., or its affiliates, is prohibited without prior written permission.

EDR and its logos (including Sanborn and Sanborn Map) are trademarks of Environmental Data Resources, Inc. or its affiliates. All other trademarks used herein are the property of their respective owners.

### **Topo Sheet Thumbnails**

This EDR Topo Map Report is based upon the following USGS topographic map sheets.

### **2012 Source Sheets**



San Quentin 2012 7.5-minute, 24000

### **1996 Source Sheets**



San Quentin 1996 7.5-minute, 24000 Aerial Photo Revised 1993 Edited 1996

#### **1995 Source Sheets**



San Quentin 1995 7.5-minute, 24000 Photo Inspected 1995 Aerial Photo Revised 1993

### **1980 Source Sheets**



San Quentin 1980 7.5-minute, 24000 Photo Revised 1980 Aerial Photo Revised 1979

### **Topo Sheet Thumbnails**

This EDR Topo Map Report is based upon the following USGS topographic map sheets.

#### **1973 Source Sheets**



San Quentin 1973 7.5-minute, 24000 Photo Inspected 1973 Photo Revised 1968

### **1959 Source Sheets**



San Quentin 1959 7.5-minute, 24000 Aerial Photo Revised 1958

### **1948 Source Sheets**



San Quentin 1948 7.5-minute, 24000 Aerial Photo Revised 1947

### **1947 Source Sheets**



San Quentin 1947 7.5-minute, 24000 Aerial Photo Revised 1947

### **Topo Sheet Thumbnails**

This EDR Topo Map Report is based upon the following USGS topographic map sheets.

### **1915 Source Sheets**



San Francisco 1915 15-minute, 62500

#### **1899 Source Sheets**

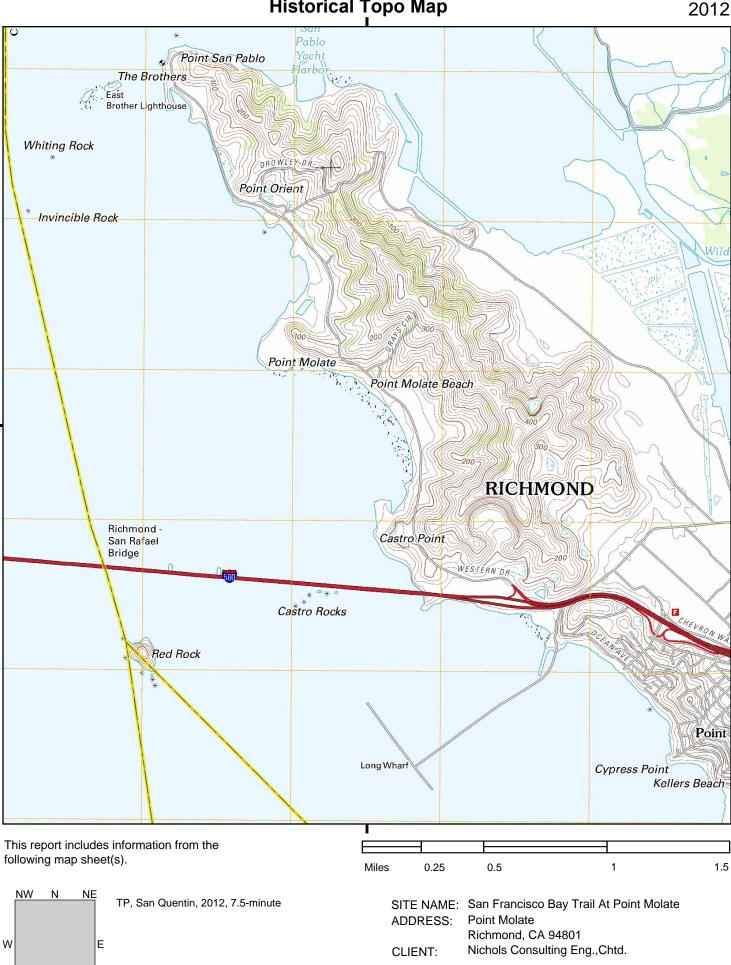


San Francisco 1899 15-minute, 62500

### **1895 Source Sheets**



San Francisco 1895 15-minute, 62500



S

SW

SE



SW S SE

E

W

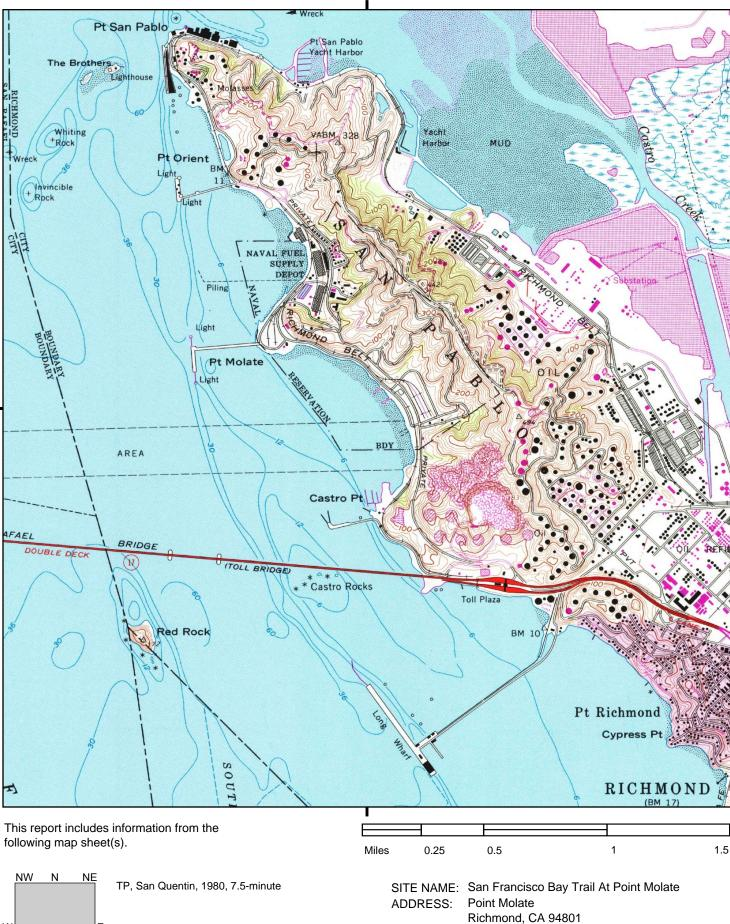
Nichols Consulting Eng., Chtd.

CLIENT:



CLIENT:

SW S SE



W

SW

S

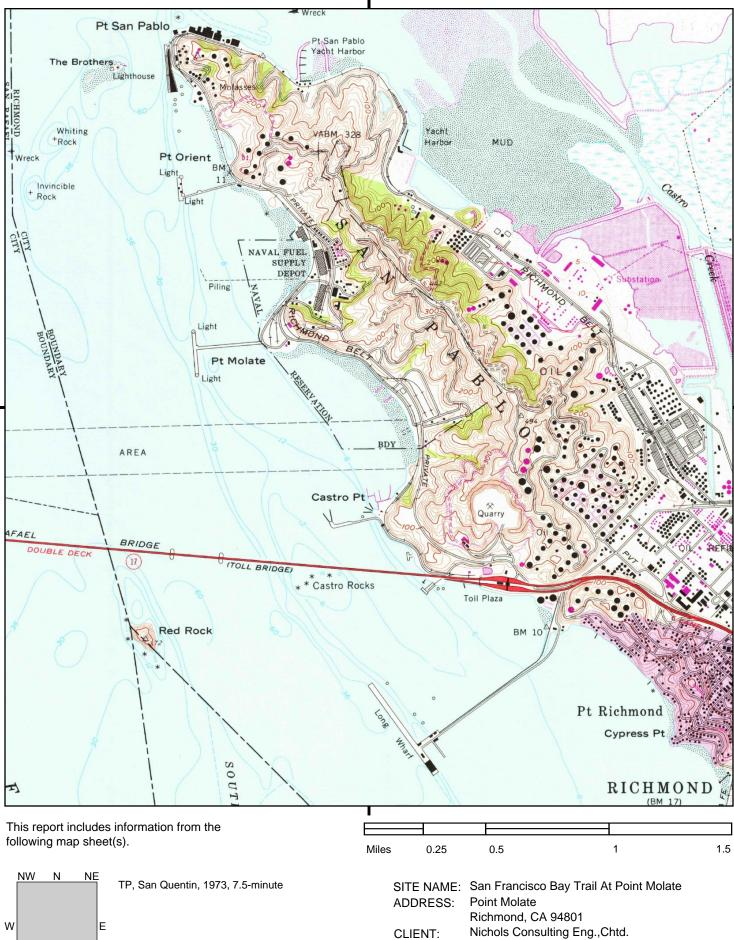
E

SE

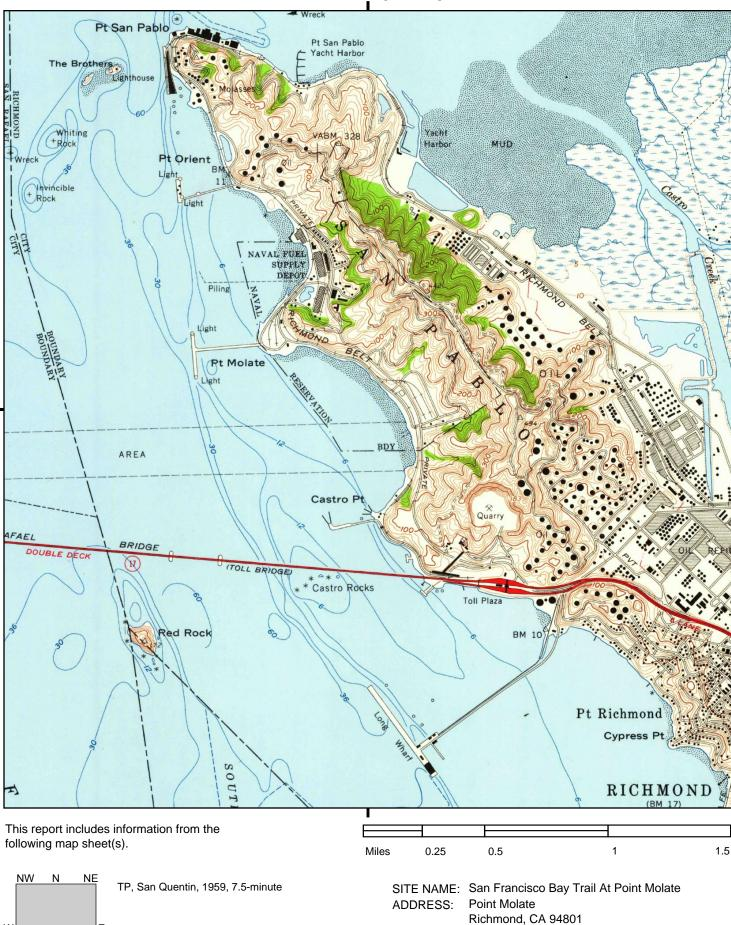
Nichols Consulting Eng., Chtd.

CLIENT:

1980



SW S SE



SW S SE

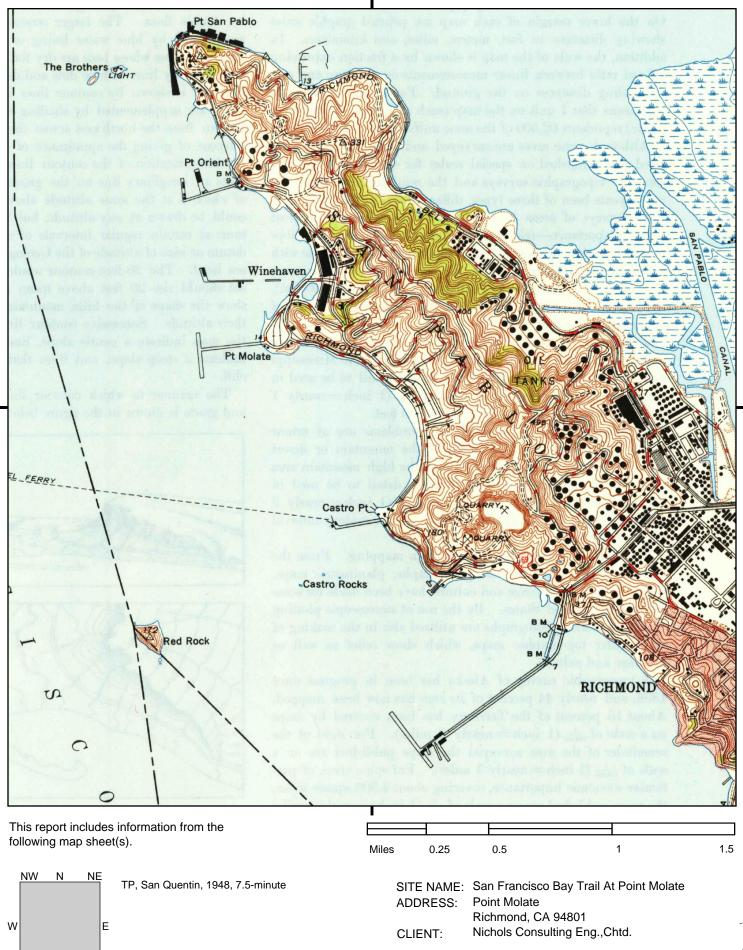
E

W

Nichols Consulting Eng., Chtd.

CLIENT:

1959



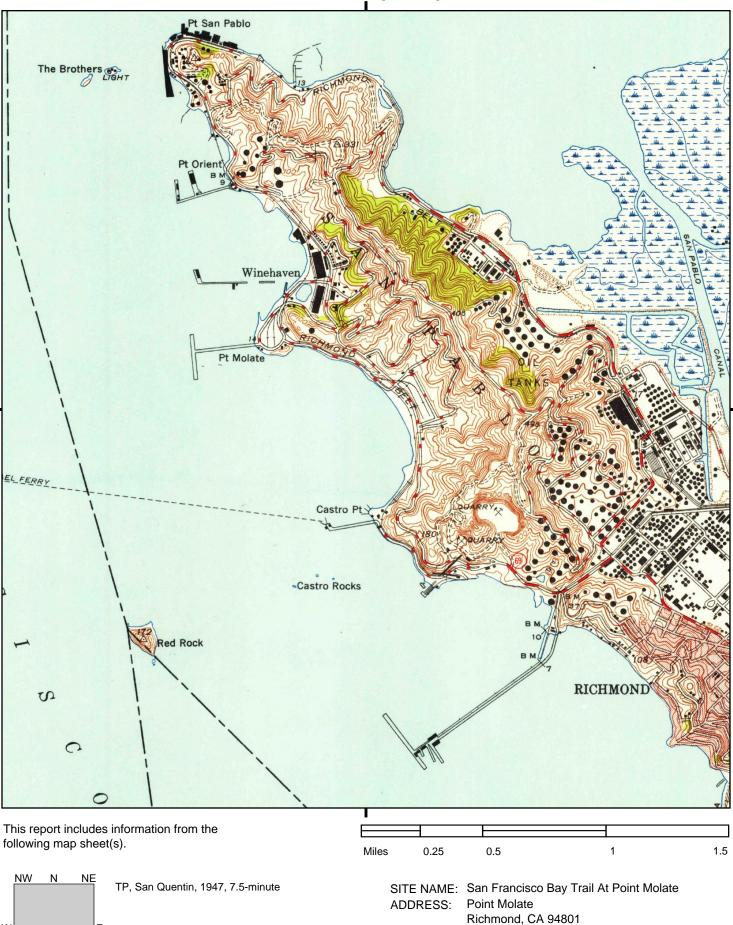
SW

S

SE

1948





W

SW

S

E

SE

CLIENT:

Nichols Consulting Eng.,Chtd.

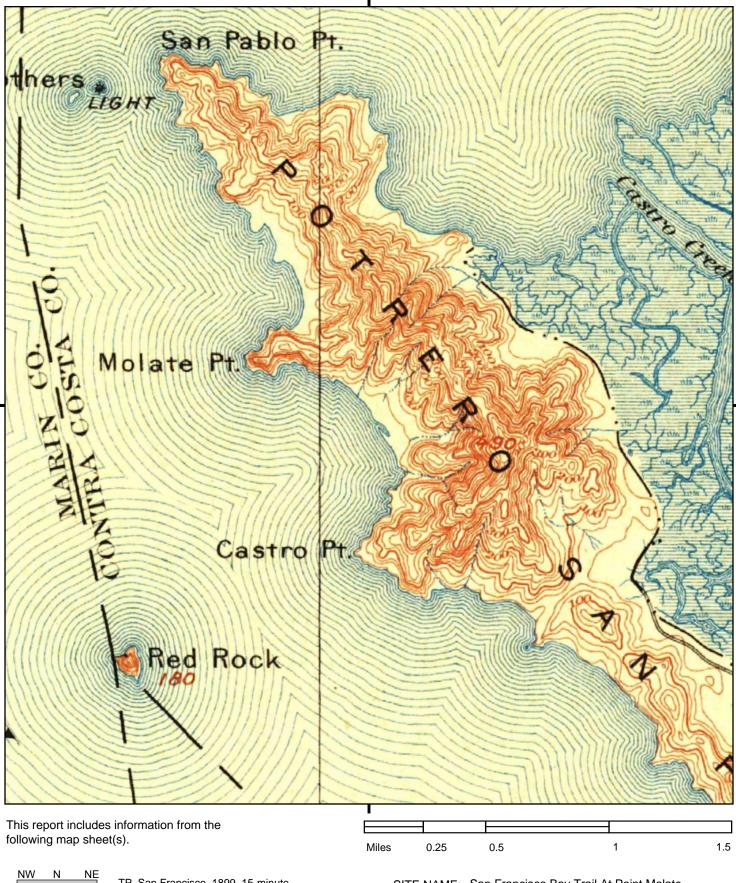
4512485 - 4 page 13

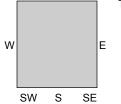


SW

S

SE

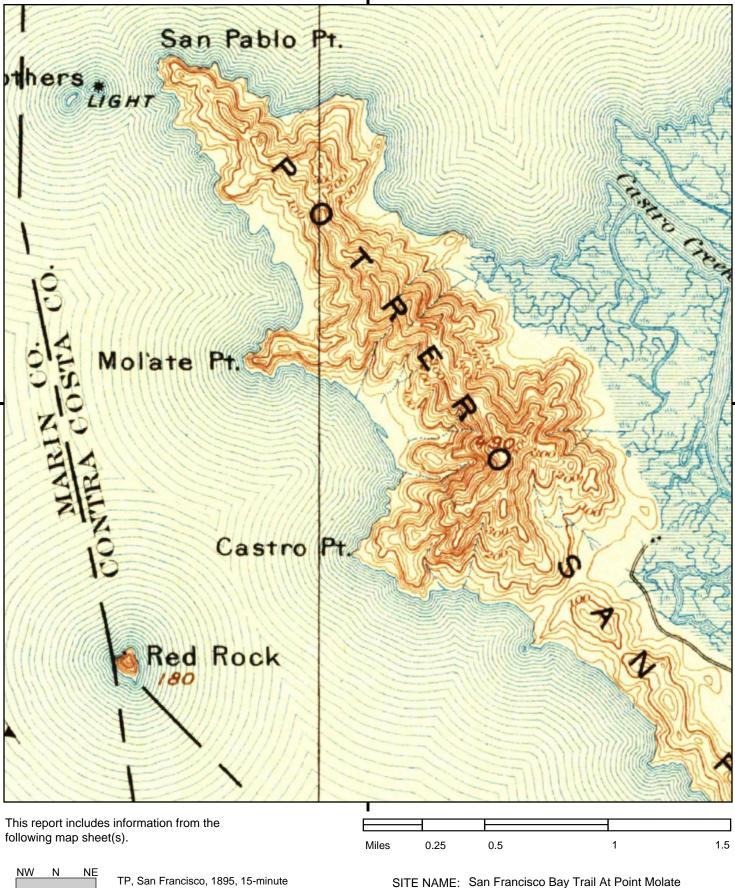




TP, San Francisco, 1899, 15-minute

SITE NAME:	San Francisco Bay Trail At Point Molate
	,
ADDRESS:	Point Molate
	Richmond, CA 94801
CLIENT:	Nichols Consulting Eng.,Chtd.

1899



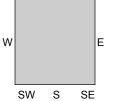
ADDRESS:

CLIENT:

Point Molate

Richmond, CA 94801

Nichols Consulting Eng., Chtd.



### San Francisco Bay Trail At Point Molate

Point Molate Richmond, CA 94801

Inquiry Number: 4512485.3 January 13, 2016

# **Certified Sanborn® Map Report**



6 Armstrong Road, 4th Floor Shelton, Connecticut 06484 Toll Free: 800.352.0050 www.edrnet.com

### Certified Sanborn® Map Report

Site Name: San Francisco Bay Trail At Point Molate Richmond, CA 94801

EDR Inquiry # 4512485.3

### Client Name:

Nichols Consulting Eng.,Chtd. 8795 Folsom Boulevard Sacramento, CA 95826

Contact: Brett Bardsley

The Sanborn Library has been searched by EDR and maps covering the target property location as provided by Nichols Consulting Eng.,Chtd. were identified for the years listed below. The Sanborn Library is the largest, most complete collection of fire insurance maps. The collection includes maps from Sanborn, Bromley, Perris & Browne, Hopkins, Barlow, and others. Only Environmental Data Resources Inc. (EDR) is authorized to grant rights for commercial reproduction of maps by the Sanborn Library LLC, the copyright holder for the collection. Results can be authenticated by visiting www.edrnet.com/sanborn.

The Sanborn Library is continually enhanced with newly identified map archives. This report accesses all maps in the collection as of the day this report was generated.

#### Certified Sanborn Results:

Site Name: Address: City, State, Zip: Cross Street:	San Francisco Bay Trail At Point Molate Point Molate Richmond, CA 94801
P.O. #	567.04.55
Project:	EBRPD SF Bay Trail at Pt Molat
Certification #	DAAA-4B40-8A29

### UNMAPPED PROPERTY

This report certifies that the complete holdings of the Sanborn Library, LLC collection have been searched based on client supplied target property information, and fire insurance maps covering the target property were not found.



Sanborn® Library search results Certification # DAAA-4B40-8A29

The Sanborn Library includes more than 1.2 million fire insurance maps from Sanborn, Bromley, Perris & Browne, Hopkins, Barlow and others which track historical property usage in approximately 12,000 American cities and towns. Collections searched:

Library of Congress
University Publications of America
EDR Private Collection

The Sanborn Library LLC Since 1866™

#### Limited Permission To Make Copies

Nichols Consulting Eng.,Chtd. (the client) is permitted to make up to FIVE photocopies of this Sanborn Map transmittal and each fire insurance map accompanying this report solely for the limited use of its customer. No one other than the client is authorized to make copies. Upon request made directly to an EDR Account Executive, the client may be permitted to make a limited number of additional photocopies. This permission is conditioned upon compliance by the client, its customer and their agents with EDR's copyright policy; a copy of which is available upon request.

#### **Disclaimer - Copyright and Trademark notice**

This Report contains certain information obtained from a variety of public and other sources reasonably available to Environmental Data Resources, Inc. It cannot be concluded from this Report that coverage information for the target and surrounding properties does not exist from other sources. NO WARRANTY EXPRESSED OR IMPLIED, IS MADE WHATSOEVER IN CONNECTION WITH THIS REPORT. ENVIRONMENTAL DATA RESOURCES, INC. SPECIFICALLY DISCLAIMS THE MAKING OF ANY SUCH WARRANTIES, INCLUDING WITHOUT LIMITATION, MERCHANTABILITY OR FITNESS FOR A PARTICULAR USE OR PURPOSE. ALL RISK IS ASSUMED BY THE USER. IN NO EVENT SHALL ENVIRONMENTAL DATA RESOURCES, INC. BE LIABLE TO ANYONE, WHETHER ARISING OUT OF ERRORS OR OMISSIONS, NEGLIGENCE, ACCIDENT OR ANY OTHER CAUSE, FOR ANY LOSS OF DAMAGE, INCLUDING, WITHOUT LIMITATION, SPECIAL, INCIDENTAL CONSEQUENTIAL, OR EXEMPLARY DAMAGES. ANY LIABILITY ON THE PART OF ENVIRONMENTAL DATA RESOURCES, INC. IS STRICTLY LIMITED TO A REFUND OF THE AMOUNT PAID FOR THIS REPORT. Purchaser accepts this Report "AS IS". Any analyses, estimates, ratings, environmental risk for any property. Only a Phase I Environmental Site Assessment performed by an environmental professional can provide information regarding the environmental risk for any property. Additionally, the information provided in this Report is not to be construed as legal advice.

Copyright 2016 by Environmental Data Resources, Inc. All rights reserved. Reproduction in any media or format, in whole or in part, of any report or map of Environmental Data Resources, Inc., or its affiliates, is prohibited without prior written permission.

EDR and its logos (including Sanborn and Sanborn Map) are trademarks of Environmental Data Resources, Inc. or its affiliates. All other trademarks used herein are the property of their respective owners.



### San Francisco Bay Trail At Point Molate

Point Molate Richmond, CA 94801

Inquiry Number: 4512485.12 January 14, 2016

# **The EDR Aerial Photo Decade Package**



6 Armstrong Road, 4th Floor Shelton, Connecticut 06484 Toll Free: 800.352.0050 www.edrnet.com

### **EDR Aerial Photo Decade Package**

Environmental Data Resources, Inc. (EDR) Aerial Photo Decade Package is a screening tool designed to assist environmental professionals in evaluating potential liability on a target property resulting from past activities. EDR's professional researchers provide digitally reproduced historical aerial photographs, and when available, provide one photo per decade.

When delivered electronically by EDR, the aerial photo images included with this report are for ONE TIME USE ONLY. Further reproduction of these aerial photo images is prohibited without permission from EDR. For more information contact your EDR Account Executive.

*Thank you for your business.* Please contact EDR at 1-800-352-0050 with any questions or comments.

#### **Disclaimer - Copyright and Trademark Notice**

This Report contains certain information obtained from a variety of public and other sources reasonably available to Environmental Data Resources, Inc. It cannot be concluded from this Report that coverage information for the target and surrounding properties does not exist from other sources. NO WARRANTY EXPRESSED OR IMPLIED, IS MADE WHATSOEVER IN CONNECTION WITH THIS REPORT. ENVIRONMENTAL DATA RESOURCES, INC. SPECIFICALLY DISCLAIMS THE MAKING OF ANY SUCH WARRANTIES, INCLUDING WITHOUT LIMITATION, MERCHANTABILITY OR FITNESS FOR A PARTICULAR USE OR PURPOSE. ALL RISK IS ASSUMED BY THE USER. IN NO EVENT SHALL ENVIRONMENTAL DATA RESOURCES, INC. BE LIABLE TO ANYONE, WHETHER ARISING OUT OF ERRORS OR OMISSIONS, NEGLIGENCE, ACCIDENT OR ANY OTHER CAUSE, FOR ANY LOSS OF DAMAGE, INCLUDING, WITHOUT LIMITATION, SPECIAL, INCIDENTAL, CONSEQUENTIAL, OR EXEMPLARY DAMAGES. ANY LIABILITY ON THE PART OF ENVIRONMENTAL DATA RESOURCES, INC. IS STRICTLY LIMITED TO A REFUND OF THE AMOUNT PAID FOR THIS REPORT. Purchaser accepts this Report AS IS. Any analyses, estimates, ratings, environmental risk levels or risk codes provided in this Report are provided for illustrative purposes only, and are not intended to provide, nor should they be interpreted as providing any facts regarding, or prediction or forecast of, any environmental risk for any property. Only a Phase I Environmental Site Assessment performed by an environmental professional can provide information regarding the environmental risk for any property. Additionally, the information provided in this Report is not to be construed as legal advice.

Copyright 2016 by Environmental Data Resources, Inc. All rights reserved. Reproduction in any media or format, in whole or in part, of any report or map of Environmental Data Resources, Inc., or its affiliates, is prohibited without prior written permission.

EDR and its logos (including Sanborn and Sanborn Map) are trademarks of Environmental Data Resources, Inc. or its affiliates. All other trademarks used herein are the property of their respective owners.

### **Date EDR Searched Historical Sources:**

Aerial Photography January 14, 2016

### **Target Property:**

Point Molate Richmond, CA 94801

<u>Year</u>	Scale	<u>Details</u>	<u>Source</u>
1939	Aerial Photograph. Scale: 1"=1000'	Flight Year: 1939	Fairchild
1948	Aerial Photograph. Scale: 1"=1000'	Flight Year: 1948	USGS
1958	Aerial Photograph. Scale: 1"=1000'	Flight Year: 1958	USGS
1968	Aerial Photograph. Scale: 1"=1000'	Flight Year: 1968	USGS
1974	Aerial Photograph. Scale: 1"=1000'	Flight Year: 1974	USGS
1981	Aerial Photograph. Scale: 1"=1000'	Flight Year: 1981	USGS
1993	Aerial Photograph. Scale: 1"=500'	/DOQQ - acquisition dates: 1993	USGS/DOQQ
1993	Aerial Photograph. Scale: 1"=500'	/DOQQ - acquisition dates: 1993	USGS/DOQQ
1993	Aerial Photograph. Scale: 1"=500'	/DOQQ - acquisition dates: 1993	USGS/DOQQ
1993	Aerial Photograph. Scale: 1"=500'	/DOQQ - acquisition dates: 1993	USGS/DOQQ
1998	Aerial Photograph. Scale: 1"=1000'	Flight Year: 1998 Best Copy Available from original source	USGS
2005	Aerial Photograph. Scale: 1"=500'	Flight Year: 2005	USDA/NAIP
2005	Aerial Photograph. Scale: 1"=500'	Flight Year: 2005	USDA/NAIP
2005	Aerial Photograph. Scale: 1"=500'	Flight Year: 2005	USDA/NAIP
2005	Aerial Photograph. Scale: 1"=500'	Flight Year: 2005	USDA/NAIP
2009	Aerial Photograph. Scale: 1"=500'	Flight Year: 2009	USDA/NAIP
2009	Aerial Photograph. Scale: 1"=500'	Flight Year: 2009	USDA/NAIP
2009	Aerial Photograph. Scale: 1"=500'	Flight Year: 2009	USDA/NAIP
2009	Aerial Photograph. Scale: 1"=500'	Flight Year: 2009	USDA/NAIP

### 4512485.12

<b>Year</b> 2010	Scale Aerial Photograph. Scale: 1"=500'	<b>Details</b> Flight Year: 2010	<i>Source</i> USDA/NAIP
2010	Aerial Photograph. Scale: 1"=500'	Flight Year: 2010	USDA/NAIP
2010	Aerial Photograph. Scale: 1"=500'	Flight Year: 2010	USDA/NAIP
2010	Aerial Photograph. Scale: 1"=500'	Flight Year: 2010	USDA/NAIP
2012	Aerial Photograph. Scale: 1"=500'	Flight Year: 2012	USDA/NAIP
2012	Aerial Photograph. Scale: 1"=500'	Flight Year: 2012	USDA/NAIP
2012	Aerial Photograph. Scale: 1"=500'	Flight Year: 2012	USDA/NAIP
2012	Aerial Photograph. Scale: 1"=500'	Flight Year: 2012	USDA/NAIP









